South-Caucasus EW4All Event

WMO activities to support flood forecasting



Dr. Hwirin Kim Head, Hydrological and Water Resources Services, WMO


hkim@wmo.int

WMO OMM

World Meteorological Organization Organisation météorologique mondiale

WEATHER CLIMATE WATER TEMPS CLIMAT EAU

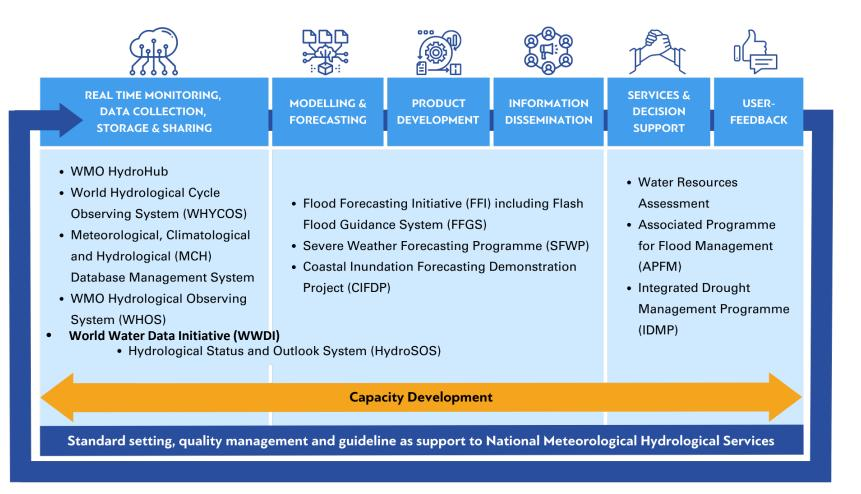
Disasters in Numbers



- Between 2000 to 2019 Over 7000 major recorded disasters
- Millions of lives lost, and billions affected
- US\$ 2.97 trillion in global economic losses
- Floods and droughts together account for nearly half of all the disasters worldwide



Value Chain from Data to Decision-Making WMO Hydro related Initiatives





WMO – Long Term Ambitions in Hydrology

- 1. No one is surprised by a flood;
- 2. Everyone is prepared for drought;
- 3. Hydro-climate and meteorological data support the food security agenda;
- 4. High-quality data supports science;
- Science provides a sound basis for operational hydrology;
- 6. We have a thorough knowledge of the water resources of our world;
- 7. Sustainable development is supported by information covering the full hydrological cycle;
- 8. Water quality is known







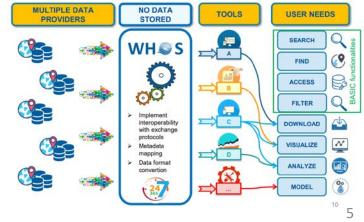


- Quality Management
 Framework
- Assessment of the performance of flow measurement instruments and techniques
- <u>The Global Hydrometry Support</u> <u>Facility (HydroHub)</u>
- Hydrological data operations and management: <u>WMO</u> <u>Hydrological Observing System</u> (WHOS)









<u>WMO Flood Forecasting Initiative</u> – <u>APFM</u>, <u>FFGS</u> and drought: IDMP



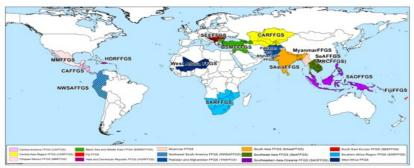




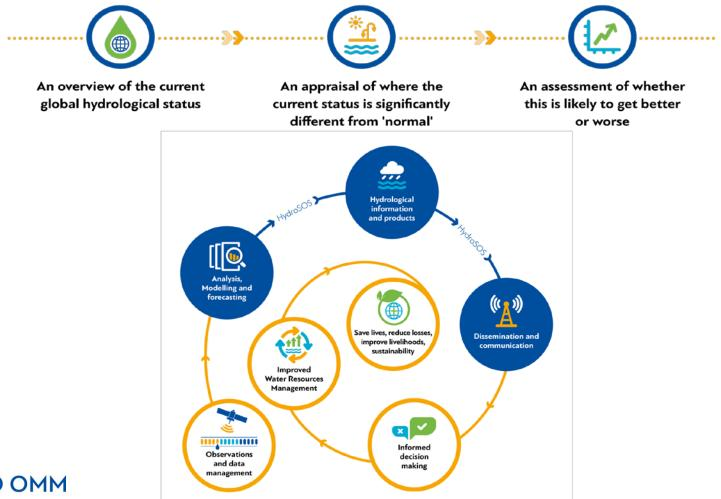




FLASH FLOOD GUIDANCE SYSTEM WITH GLOBAL COVERAGE



 WMO Global Hydrological Status and Outlook System (HydroSOS)





Capacity building in hydrology and water resources management



The World Water Data Initiative (WWDI)



WMO and Emerging Technologies

- Through Public Private Engagement (PPE) – piloting AI based flood forecasting
- Hydrohub Innovation Call
- Research call for proposals Use of drones for hydrometry or rating curves/riverbed profiling
- Integrated urban services and use of IoT sensors









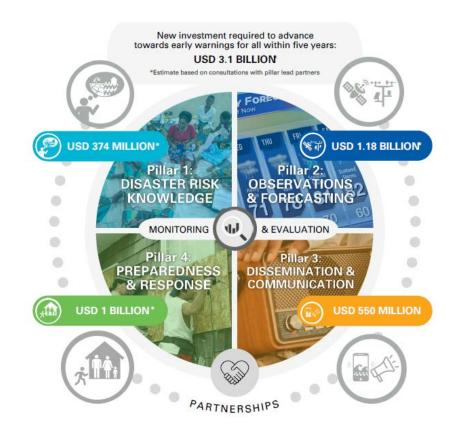
EARLY WARNINGS FOR ALL (EW4AII)

 In March 2022, United Nations Secretary-General, António Guterres, announced the United Nations would spearhead new action to ensure every person on Earth is protected by early warning systems within five years. He tasked the World Meteorological Organization to lead this effort.

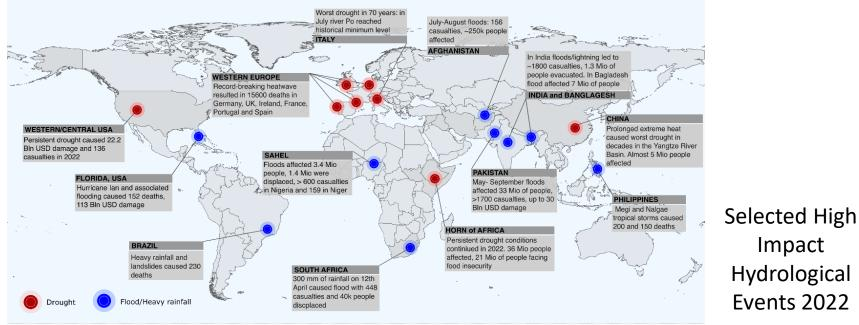
Pillar Leads:

Pillar 1: UNDRR Pillar 2: WMO Pillar 3: ITU Pillar 4: IFRC



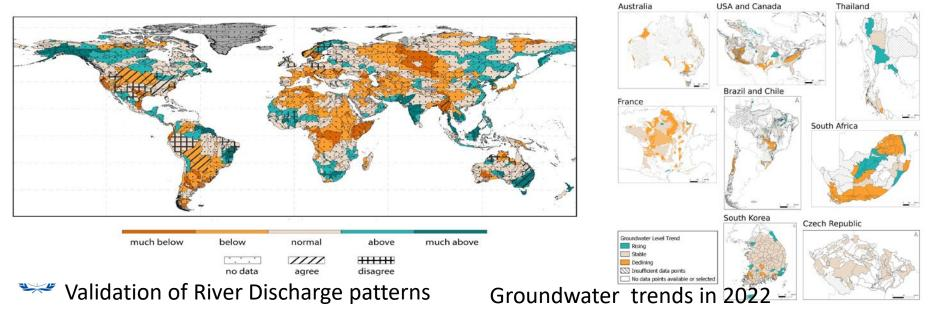


State of Global Water Resources 2022



Sources: WMO Global State of the Climate Report 2022, EM-DAT, 2023; World Bank; ReliefWeb and others

Impact



Ongoing Regular Activities

Ongoing Activities for Guidance Materials:

Guide to Hydrological Practices (WMO-No. 168) Volume 2: Management of Water Resources and Application of Hydrological Practices

in coordination with HCP, INFCOM and SC-HYD - ongoing
 Seasonal Hydrological Prediction - completed
 Assessment guidelines of E2E EWS for Floods – completed
 Guidelines for Verification of hydrological forecasting- under development
 Inventory of interoperable platforms and models – completed
 Updating Manual (Guide) on Flood Risk Mapping – undergoing peer review
 Coastal Inundation Forecasting Initiative Guideline – completed

Other Materials:

Manual on Low Flow Estimation and Prediction - 2008 Manual for the Estimation of Probable Max. Precipitation - 2009 Guidelines for the Assessment of Uncertainty for Hydrometric Measurement" 2017 (WMO-No. 1097) Guidance on Environmental Flows, Integrating E-flow Science with Fluvial Geomorphology to Maintain Ecosystem Services - WMO, 2019 (WMO, No. 1235)Manual on Flood Forecasting and Warning - 2011 Guidelines on the role, operation and management of National Hydrological Services - WMO, 2006 (WMO, No. 1003)

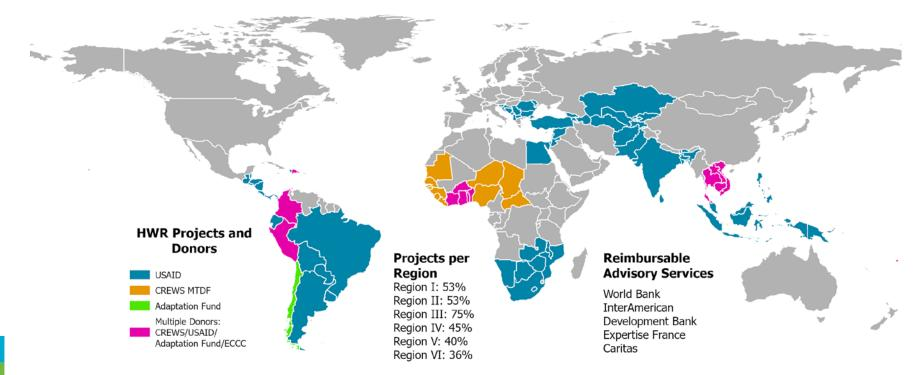
IFM:

- Measures and Strategies for IFM
- Concept Paper
- 4 IFM Policy papers with 3 Case Study



Groundwater trends in 2022

Activity Brief: Extrabudgetary Project (95 Countries)



WMO's Strategic Objectives 1.3

Further develop services in support of sustainable water management



Flash Flood Guidance System with Global Coverage

Black Sea and Middle East FFGS: Armenia, Azerbaijan, Bulgaria, Georgia, Jordan, Lebanon, Israel and Türkiye (RC);

South East Europe FFGS: Albania, Bosnia and Herzegovina, Croatia, Moldova, Montenegro, Romania, Serbia, Slovenia, North Macedonia, and Türkiye (RC);



Flash floods occurs FFGS serves more than quickly, within **3** billion people 6 hours of the rain event. around the world saving lives and decreasing economic losses More than More than 500 Hands-on FFGS trainings Trained **60** wмо forecasters 67

Countries cov

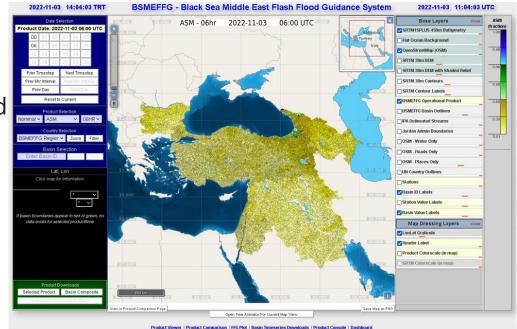
Certified FFGS Programme

Trainers

Second FFGS Global Workshop

Steering Committee Meeting of The Black Sea Middle East Flash Flood Guidance (BSMEFFGS) Project Antalya, Türkiye, 8 -9 November 202

FFGS User Training Workshop & Discussion for Future Plans in Mar, 2024





Countries suggestions

Azerbaijan

• Request to have Moodle platform in other UN languages (request for also Turkish).

- Following the presentation of the Global FFGS status map, the country suggested to have it available in other WMO languages.
- The country also requested radar training, as they now have radars.
- Having refresher trainings for the FFGS users in person.
- Inclusion of DRMA experts in future FFGS trainings.

Georgia

•Improvement of the re-delineation currently on-going with HRC

•Training on radars in FFGS, their connection with the products and improvement they •Request for the warning message app from TSMS



WEATHER CLIMATE WATER TEMPS CLIMAT EAU



WMO OMM

World Meteorological Organization Organisation météorologique mondiale

Thank you