South Caucasus Early Warnings for All Events, Geneva, 14 December 2023

WMO Integrated Process and Prediction System (WIPPS)

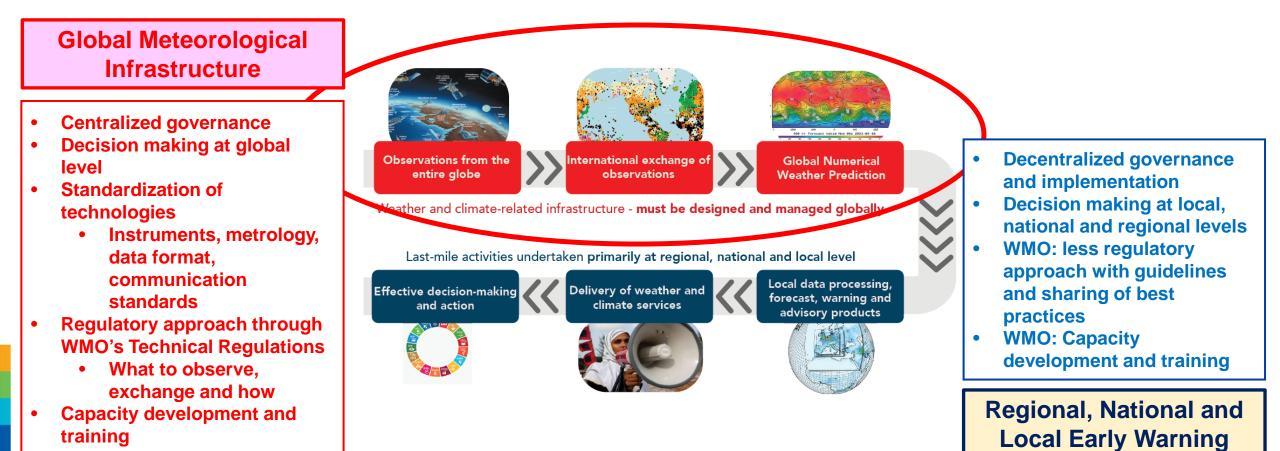
Yuki Honda Head, Earth System Prediction Division, Infrastructure Department WMO





The Value Chain

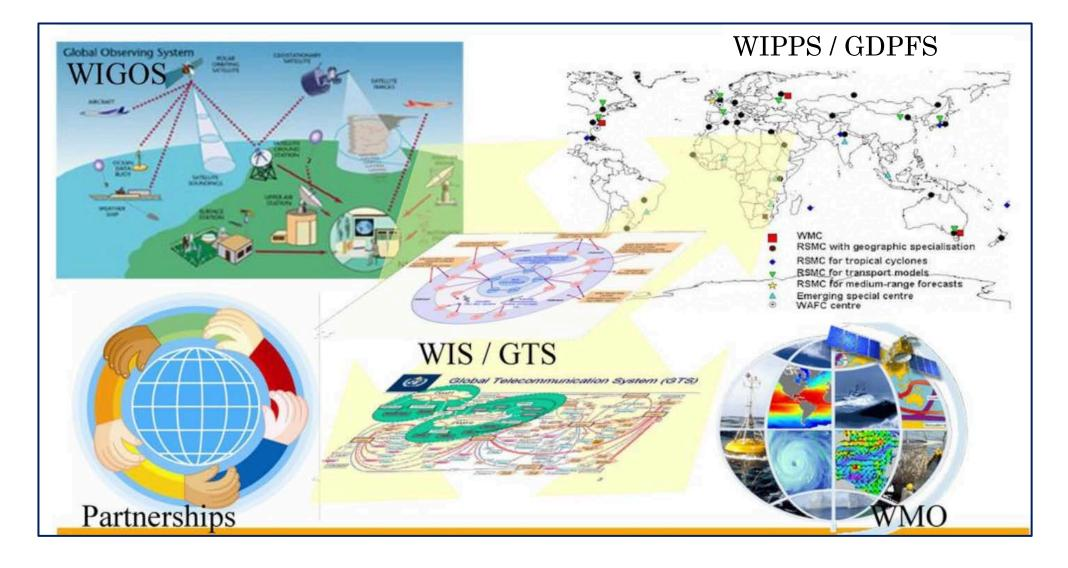
Successful application of weather and climate services depend on a functioning meteorological value chain



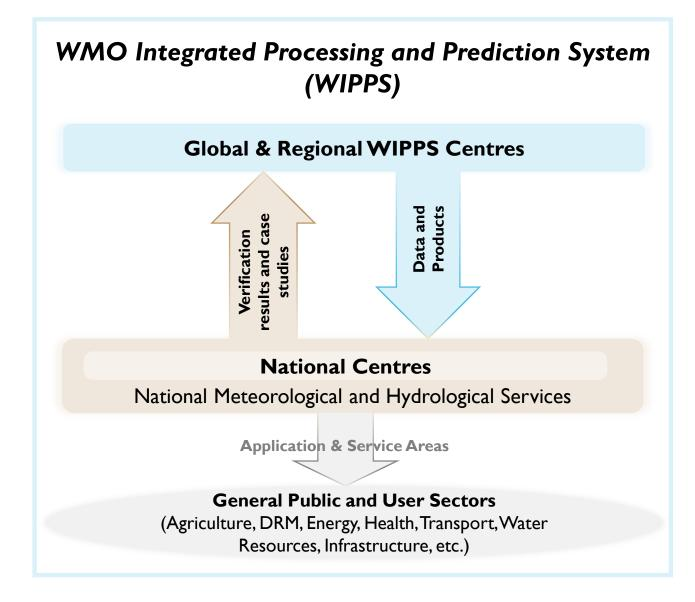
Services



Global Infrastructure The WMO World Weather Watch architecture



GDPFS/WIPPS Structure - simplified





General purpose activities (12)

- Global deterministic numerical weather prediction
- Limited area deterministic numerical weather prediction
- Global ensemble numerical weather prediction
- Limited area ensemble numerical weather prediction
- Global numerical long-range prediction
- Global numerical sub-seasonal forecasts
- Annual to decadal climate prediction
- Numerical ocean wave prediction
- Global numerical ocean prediction
- Nowcasting
- Sub-seasonal to seasonal hydrological prediction
- Snow cover prediction

<u>Specialized activities (13)</u>

- Regional climate prediction and monitoring
- Coordination of multi-model ensemble prediction for long-range forecasts
- Coordination of multi-model ensemble for sub-seasonal forecasts
- Coordination of annual to decadal climate prediction
- Regional severe weather forecasting
- Tropical cyclone forecasting, including marine-related hazards
- Nuclear environmental emergency response
- Non-nuclear environmental emergency response
- Atmospheric sand and dust storm forecasts
- Volcano watch services for international air navigation
- Marine meteorological services
- Marine environmental emergency response
- Flash flood forecasting

Non-real-time activities (5)

- Coordination of deterministic numerical weather prediction (NWP) verification
- Coordination of ensemble prediction system (EPS) verification
- Coordination of wave forecast verification
- Coordination of tropical cyclone forecast verification
- Coordination of observation monitoring





RSMC for **global deterministic NWP**

Activity specification

- a. Produce global analyses of the three-dimensional structure of the atmosphere;
- b. Produce global forecast fields of basic and derived atmospheric parameters;
- **c.** Make available on WIS a range of these products; the list of mandatory and highly recommended global deterministic NWP products to be made available is given in Appendix 2.2.1;
- **d. Produce verification statistics** according to the standard defined in Appendix 2.2.34, and make them available to the Lead Centre(s) for DNV;
- e. Make available on a website up-to-date information on the characteristics of their global

Minimum list of mandatory products

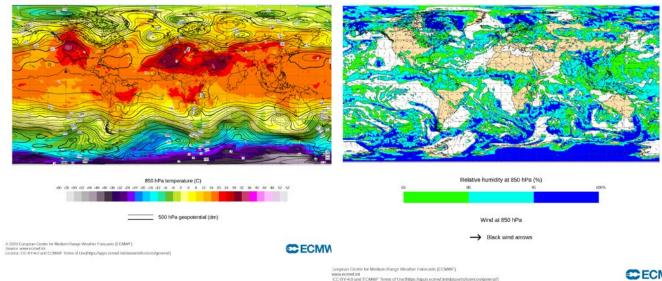
Parameter	Level (hPa)	Resolution	Forecast range	Time steps	Frequency
Geopotential height	850/500/250		Up to 3 days/ Beyond 3 days up to 6 days	Every 6 hours/ Every 12 hours	Twice a day (0000 and 1200 UTC)/ Once a day
Temperature	850/500/250	Í I			
Wind zonal velocity (u) and meridional velocity (v)	925/850/700/500/250				
Relative humidity	850/700	1.5°× 1.5°			
Divergence, vorticity	925/700/250				
MSLP	Surface				
2-m temperature					
10-m u, 10-m v	Surface				
Total precipitation					

Geopotential 500 hPa and temperature at 850 hPa

Base time: Fri 06 Aug 2021 00 UTC, Valid time: Mon 16 Aug 2021 00 UTC, - T+240 h, Area : Global

Wind and relative humidity at various pressure levels

Base time: Fri 06 Aug 2021 00 UTC, Valid time: Mon 16 Aug 2021 00 UTC, - T+240 h, Area : Global, Level : 850



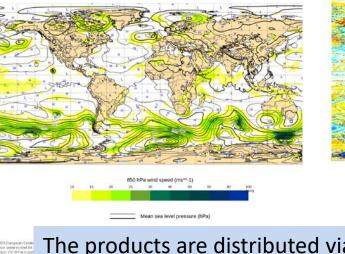
Some products of RSMC ECMWF for global deterministic NWP

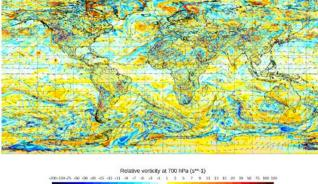
Mean sea level pressure and wind speed at 850 hPa

Base time: Fri 06 Aug 2021 00 UTC, Valid time: Mon 16 Aug 2021 00 UTC, - T+240 h, Area : Global

Vorticity and wind at 700 hPa

Base time: Fri 06 Aug 2021 00 UTC, Valid time: Mon 16 Aug 2021 00 UTC, - T+240 h, Area : Global, Parameter : Relative vorticity



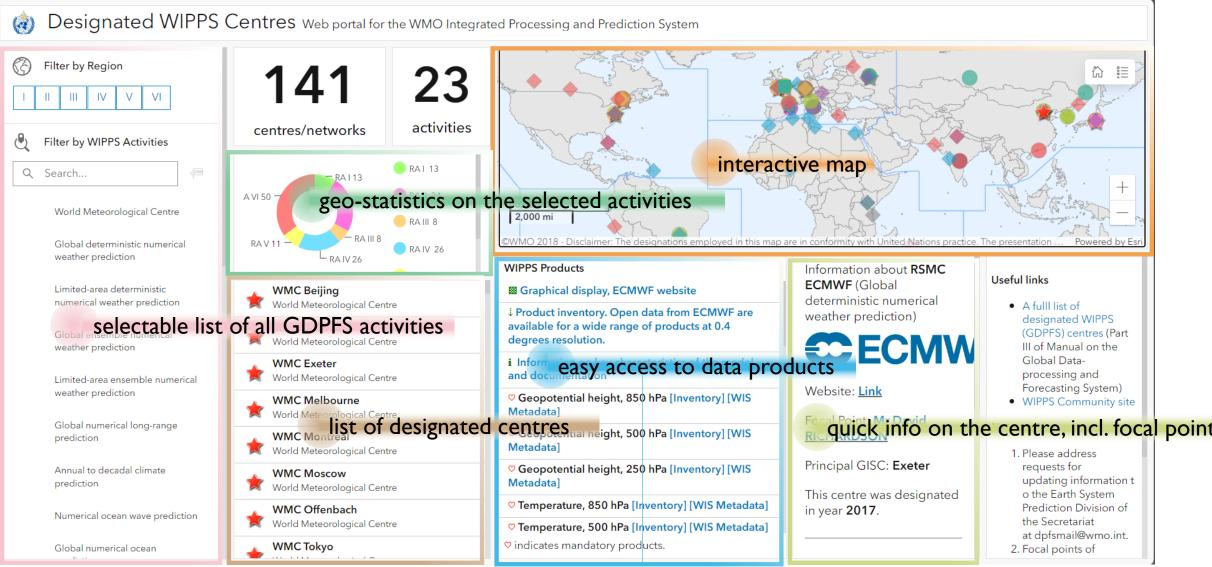


Wind at 700 hPa

The products are distributed via WIS in the GRIB format.

WIPPS web portal

\checkmark The web portal has been designed to improved data discoverability and accessibility



Mandatory products depicted by the Manual are listed here. Each links to a GISC of the WIS.

Provision of high-resolution NWP grid data from WMCs

WMC Washington (NCEP): Provision of high-resolution NWP grid data

Modeling System	Cadence/ Forecast Length	Products/Resolution of NWP data
<u>GFS</u> (Global weather and waves, deterministic, 13 km);	4 cycles, 16 days	0.25 ⁰ , 0.5 ⁰ and 1 ⁰ data, 743 variables (surface and upper air); <u>Available in GRIB2 via</u> <u>ftp</u> ; <u>Available in GRIB2 via https</u> ; <u>Available in GRIB2 via AWS</u>
GEFS (Global weather and waves, 31- member ensembles, 25 km)	4 cycles, 16 days except 35 days at 00z	0.25 [°] , 0.5 [°] and 1 [°] data, 505 variables, raw and bias corrected (surface and upper air); <u>Available in GRIB2 via FTP</u> ; <u>Available in GRIB2 via HTTPS</u> ; <u>Available in GRIB2 via AWS</u>

Plan to update soon

WAM-IPE (Whole Atmosphere, Space)	4 cycles a day, 48 hrs	Available in netCDF via FTP;	Available in netCDF v

- All data freely available through FTP, HTTPS, and selected data on AWS (with longer retention time) in real-time, including unrestricted global observations in BUFR format for analysis and data assimilation. Longer archives are available through <u>NCEI</u> with additional filtering capabilities.
- Widely used worldwide for downscaling, initializing limited-area models (IC/BC), and various forecast applications
- GFS full resolution (C768L127) native model data available through AWS for running FV3 based NWP models
- Output from several high-resolution limited area deterministic models (NAM, RAP, HRRR) and ensemble models (SREF, HREF) are also available for North American Domain and other selected domains including Alaska, Hawaii, Guam and Puerto Rico
- Complete inventory of all NCEP operational models and their data availability is listed <u>here</u>.

Collected information at the GDPFS Symposium (2022)

stry); Available in GRIB2 via

per air); Available in GRIB2

nd bias corrected); Available

upper air), TC track and

ed products at 3 km

IB2 via https

via HTTPS

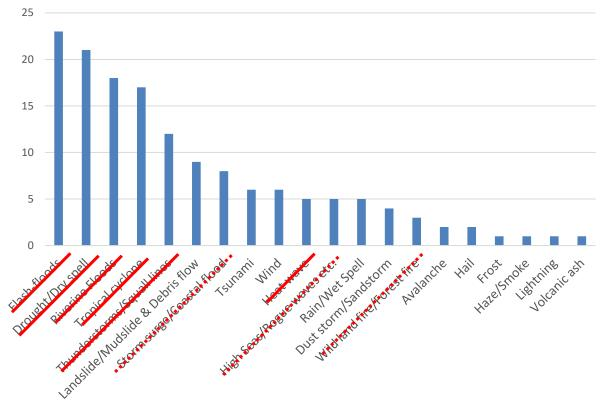
Information for all presenters

- EW4All Initiative: Approach to identify priority hazards

- For the short-term activities of INFCOM, the six hazards were identified, mainly based on the hazards that were most frequently identified as "priority hazards" by the 30 countries.
 - Flash-floods
 - Drought/Dry spell
 - Riverine Floods
 - Tropical cyclone
 - Thunderstorms/Squall lines
 - Heat wave
- List of hazard types: defined by the implementation plan of the WMO Catalogue of Hazardous Events.



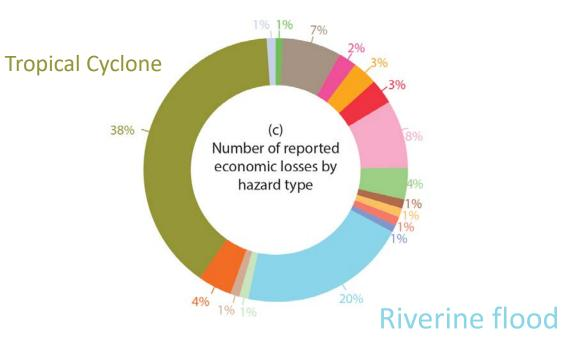




Inclusion of hydrology in WIPPS (ET-OHPS and HydroSOS)

- EC-76 (2023) Resolution 3.2(13)/1
- Establishment of Regional Specialized Hydrological Centres (RSHC):
- - RSHCs for S2S hydrological prediction
- - RSHCs for snow cover prediction
- RSHCs for flash flood forecasting
- ET-OHPS
- Riverine flood, drought
- First meeting from 28 to 30 Nov. 2023
- HydroSOS
- The Hydrological Status and Outlook System

Riverine flood is the second hazardous type in terms of economic losses.



Source: WMO Atlas of Mortality and Economic Losses from Weather, Climate and Water Extremes (1970–2019)



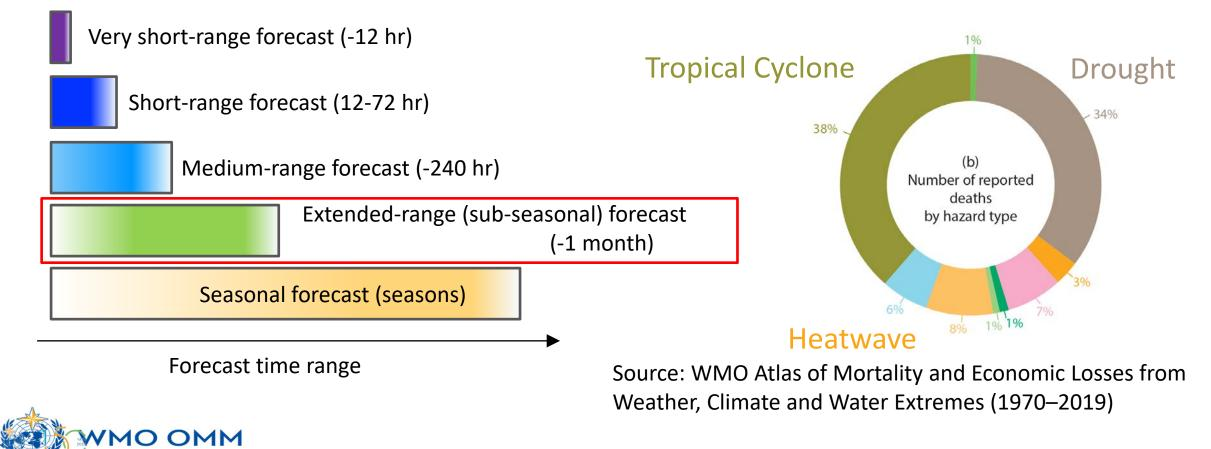
Seamless early warning services

(LC-SSFMME, GPC-SSF)

GPC-SSF and LC-MMESSF have been established to fill the gap of forecast time ranges.


IMO-WMC

Á drought and heatwave can persist a long period (weeks-months), impacting the society.



WIPPS Workshop as the 2nd WMC Workshop (14-16 Nov. 2023, Geneva, Switzerland)

The Workshop sought to facilitate the implementation of new requirements to meet user needs for the "Early Warnings for All" initiative.



IMO-WMO

WMO

All presentations are available on the minisite of the WIPPS Workshop.

Thank you



WORLD METEOROLOGICAL ORGANIZATION



wmo.int