South-Caucasus EW4All event

WMO activities related to observations and monitoring

Dr D. Berod, Head, Earth System Monitoring Division 15.12.2023





WMO OMM

World Meteorological Organization Organisation météorologique mondiale

Global Earth System infrastructure value chain



Weather, climate and water related infrastructure must be designed and managed globally

Last-mile activities undertaken primarily at regional, national and local level



č

WMO Integrated Global Observing System

Objective 2.1 Optimize the acquisition of Earth system observation data through the WMO Integrated Global Observing System (WIGOS)

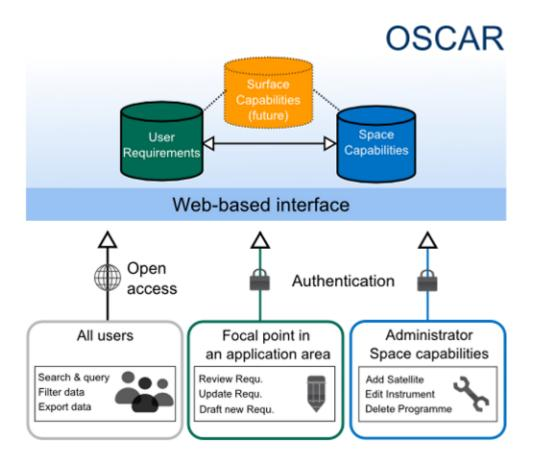
Focus in 2024-2027:

- A. The availability and scope of observational data increased
- B. Observations across domains into WIGOS integrated
- C. Observations to support climate adaptation and mitigation coordinated
- D. New technologies brought into operations
- E. Environmentally sustainable design of WMO observing programmes ensured





WMO Observing Systems Capability Analysis and Review tool (OSCAR)



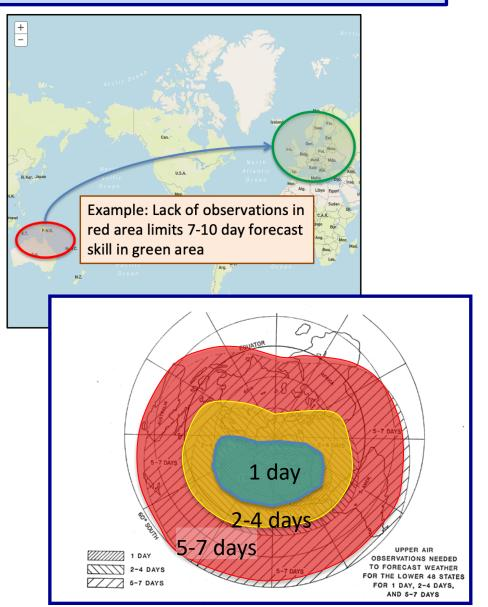


Inherently global nature of NWP has profound implications for observational requirements

• Observations are valuable, BUT

- Single, isolated observations are not a useful basis for prediction;
- Jigsaw puzzle analogy: Individual pieces are useless; many pieces together can form a picture;
- In meteorology the puzzle is global, requiring international data exchange;
- Many extremely important observations are made not for local users, but for the benefit of fellow WMO Members, especially at longer forecast ranges;
- International exchange important even for localized NWP: <u>Limited Area Models</u> <u>cannot be run effectively inside a global</u> <u>model if the two see different sets of</u> <u>observations;</u>





GBON Concept in a nutshell: "Turn the map green and fill in the missing dots"

GBON: A WMO initiative to turn coverage map green: A global network that meets global requirements, based on a global design, monitored globally;

- GBON Regulatory Material will clarify obligations of WMO Members to exchange observations at set horizontal resolution and set frequency; based on results from WMO Impact Workshops held since 1999 (latest in Shanghai 2016), and 20 years of CBS recommendations;
- Some Members will need support in order to implement GBON: Systematic Observations Finance Facility (SOFF)

Filling the gap in observational coverage Role of Regulatory Material

- I. Requirements and gap analysis;
- II. Outreach and advocacy explaining the benefits of observations and data exchange to stakeholders;
- III. Data policy affirmation of commitment to exchange data for certain purpose(s), built on existing frameworks e.g. the WMO Convention, Paris Agreement, …
 - WMO Res. 40 (and new draft Res. 42); Res. 34 (Cg-18);
- IV. Regulatory material national governments agreement on specifics of data exchange;
 - <u>GBON provisions in new Manual on WIGOS;</u>
- V. Financial and technical support;
 - Systematic Observation Finance Facility;



Objective 2.2 Improve and increase access to, exchange and management of current and past Earth system observation data and derived products through the WMO Information System

Focus in 2024-2027:

- Data discovery and accessibility improved
- B. Data exchange across the Earth system enabled
- C. Long-term stewardship of Earth system data ensured
- D. Member-focused software platforms enhanced and sustained

WMO Information System (WIS) GAW World Data Centres GCOS Data Centres Global Run-off Data World Centre Global Precip Radiatio Internet Centre DCPC Climatology Centre Regional Climate Centres Internet 0 Area Meteorological Data munication Networks (AMDCNs) NC/O NC/ Commercia GISC IRI and other service providers climate research nstitutes NC GISC Universities WIS Core network Internet NC DCPC GISC - GISC O World Data Internet Centres Internationa Satellite Satellite semination projects (e.g. RA VI Copernicus) Two-Way IGDDS, System EUMETSAT, etc = National Centre NC Internet DCPC = Data Collection and **Production Centre** GISC = Global Information System Centre Network connection

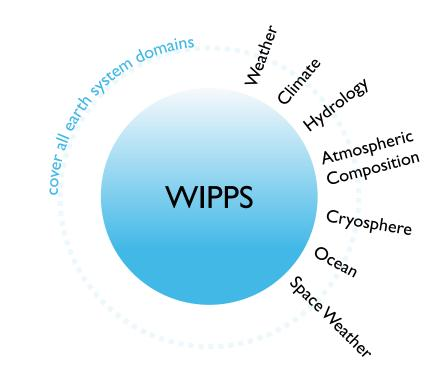


Objective 2.3 Enable access to and use of numerical analysis and Earth system prediction products at all temporal and spatial scales from the WMO Integrated Processing and Prediction System

Focus in 2024-2027:

- A. The availability of model and analysis products for Members across all Earth system domains increased
- B. Interoperability and interconnectedness across the domains of the Earth system built
- C. Availability, quality, accessibility, and usage of data products to support adaptation and mitigation enhanced
- D. The implementation of new technologies, especially Artificial Intelligence (AI), encouraged
- E. Data products are fit-for-purpose and targeted at user needs

WMO Integrated Processing and Prediction System (WIPPS)





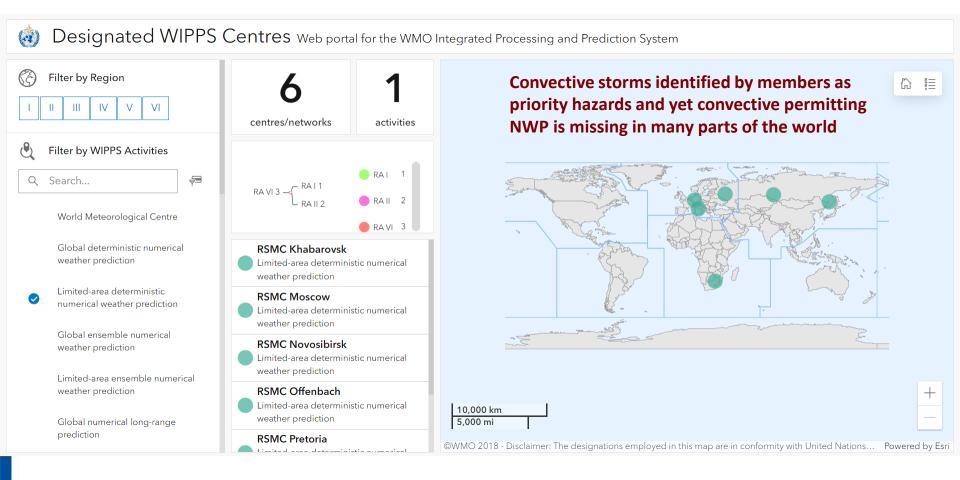
Areas of WIPPS to be improved for EW4All

- 1. Accessibility and discoverability of WIPPS products
- 2. Availability of WIPPS products
- 3. Guidance for accessing and utilising WIPPS products





WMO Integrated Processing and Prediction System (WIPPS)





WMO activities on Hydrological observations

Data collection: WHYCOS and HydroHub, Project X



- User requirements approach
- Monitoring network design from global to national
- Data policy implementation, including outreach and communication (with support from World Water Data Initiative)

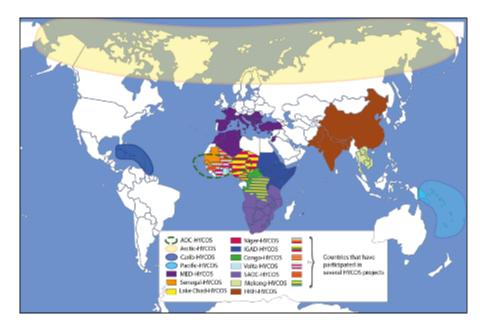
WHYCOS World Hydrological Cycle Observing System

WHYCOS concept has been implemented through a twopronged, fully integrated approach whereby

 a global coordination mechanism provides the framework and general guidance, and
a series of HYCOSs, independent but coordinated, provide the implementation at the river basin or regional level to address the local specific needs.

 WHYCOS focuses on the development and enhancement of water monitoring and information systems across various segments of the hydrological cycle, including primarily the quantity and quality of surface water and groundwater



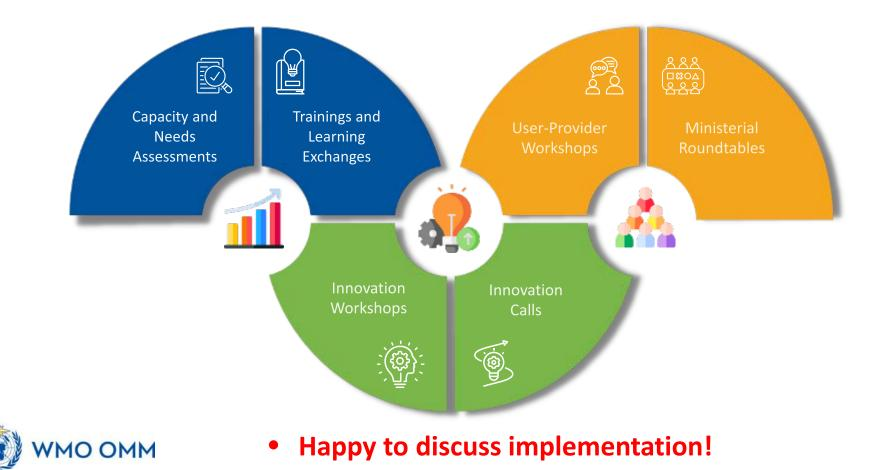


- Launched in 1993, over 15 regional components implemented
- Currently, most of the projects have usually broader scope than only HYCOS, also EWS and services and community level engagement

WMO HydroHub


Overall Goal

Enhanced and sustainable monitoring and information support NMHSs' effective delivery of hydrological services for disaster risk reduction, social and economic development, and environmental protection



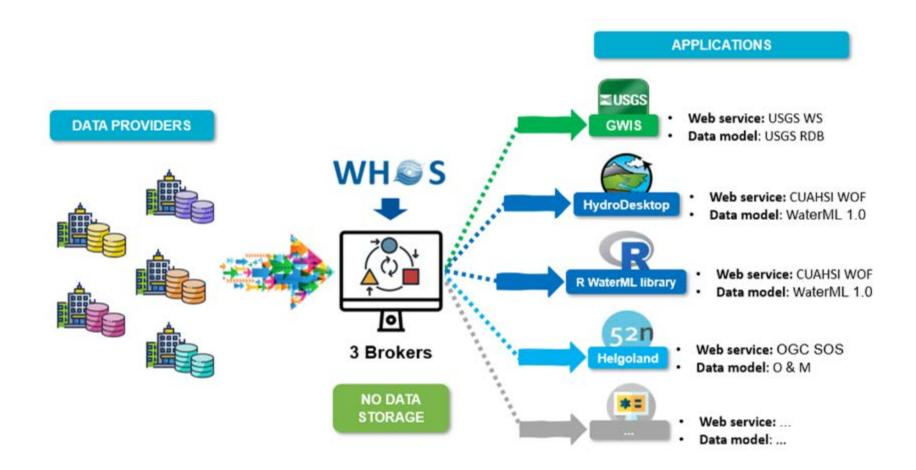
Meteorological, Climatological and Hydrological Database Management System (MCH)

Graphs, tables, maps



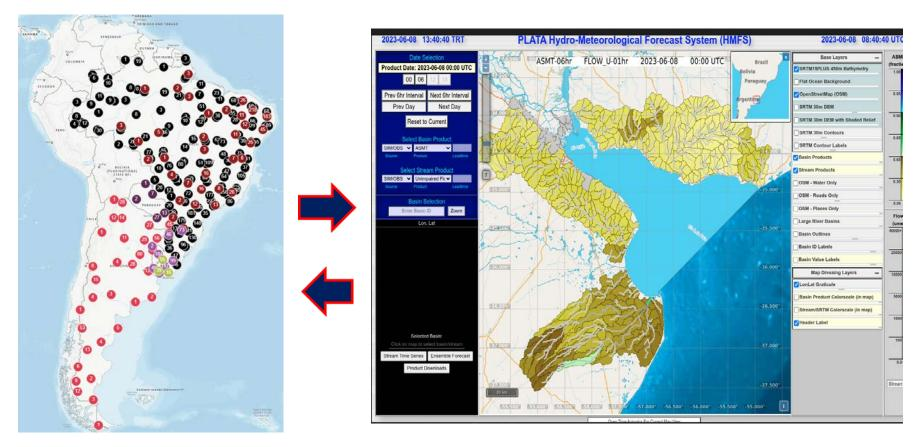


WMO Hydrological Observing System (WHOS)





WHOS Linkage to Forecasting System



• WHOS supports data:

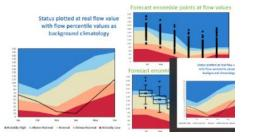
VMO OMM

- PROHMSAT Plata (hydrometeological forecast and Early Warning System
- Decision Support System of la Plata (DSS) developed by the 5 countries in La Plata Basin and the CIC Plata
 - Uruguay importing hydrometeological data from Argentina and Brazil

HydroSOS: Assessment of the current and nextfuture situation of the hydrological cycle at all





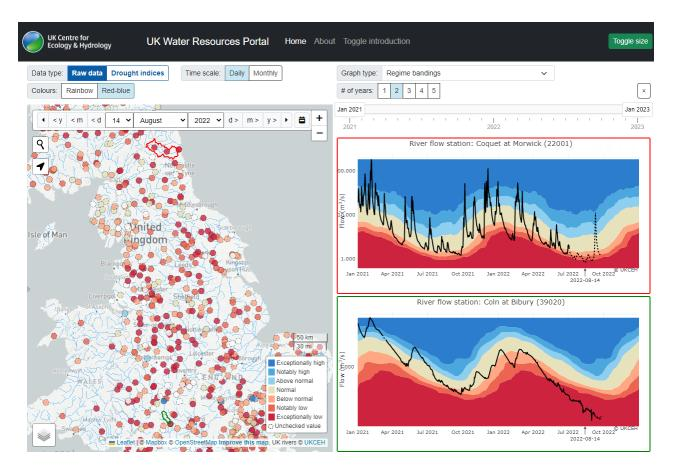


- For and by national hydrometeorological services
- Data platform: in situ and satellite
- Global and regional models

MO OMM



Hydrological Status : Examples -Streamflow




https://eip.ceh.ac.uk/hydrology/water-resources/

Courtesy: Alan Jenkins, CEH, Oct 2022



Conclusions: Hydrology as key part of the Earth system monitoring, contributing to EW4A





Practical, interoperable tools and standards across all Earth domains for

- Observing systems
- information systems
- Modeling and forecast
- Across time and space scales
- All WMO Members and partners

- WMO unified data policy
- Global observing network

WEATHER CLIMATE WATER TEMPS CLIMAT EAU





WMO OMM

World Meteorological Organization Organisation météorologique mondiale